Exhibit C

Free State 3F Map for State Representative Districts and Selected Information from the KLRD Map Packet

The full map packet for the Free State 3F map is available on the Kansas Legislative Research Department's website at

 $\frac{http://www.kslegresearch.org/KLRD-web/Publications/Redistricting/2022-Plans/House/Freestate_3F-packet.pdf$

Freestate 3F for KLRD TR

Cities class 1 or 2
County
Unterstate Highways
Districts

page 1 of 17



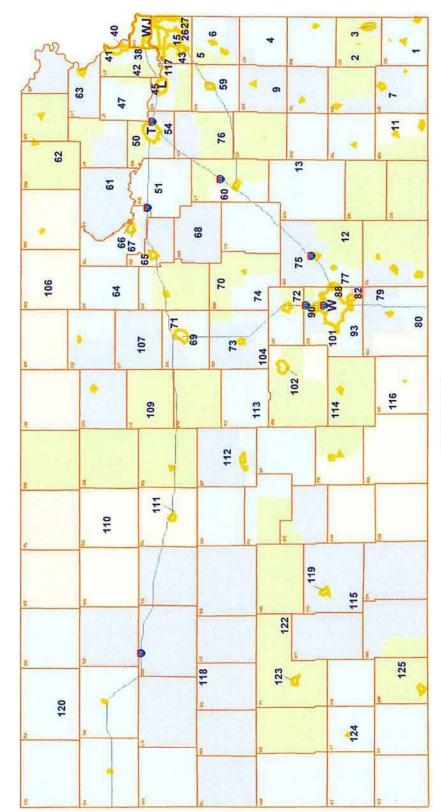
Kansas Legislative Research Dept. 03/18/2022

Miles

75

20

25



@2021 CALIPER

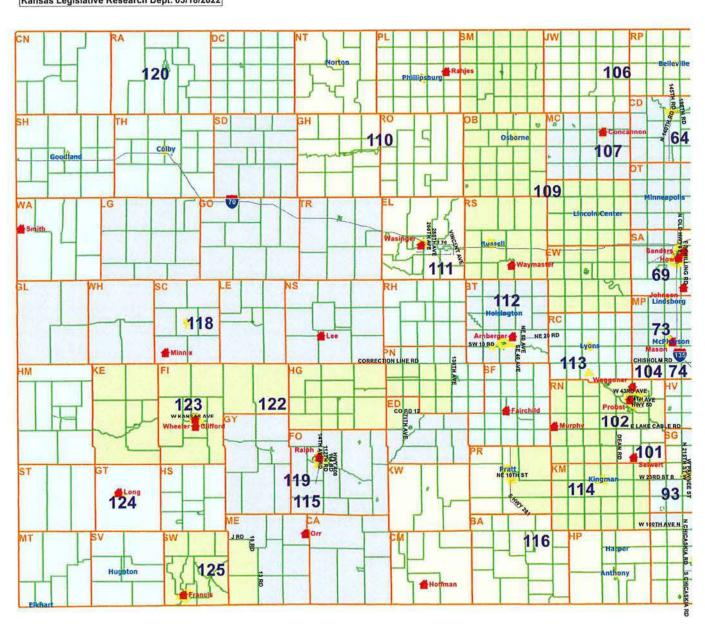
WJ=Wyandotte and Johnson County districts 5,8,14-37,39,43,48,49,78,108,121 W= Wichita districts 81-101, 103,105 T=Topeka districts 50,52-58 L=Lawrence districts 10,42,44-47

Freestate 3F for KLRD TR Voting District Cities class 1 or 2 County Interstate Highways House Incumbent Districts 0 20 40 60 Miles Kansas Legislative Research Dept. 03/18/2022

Freestate 3F for KLRD TR

Western Kansas

Page 2 of 17



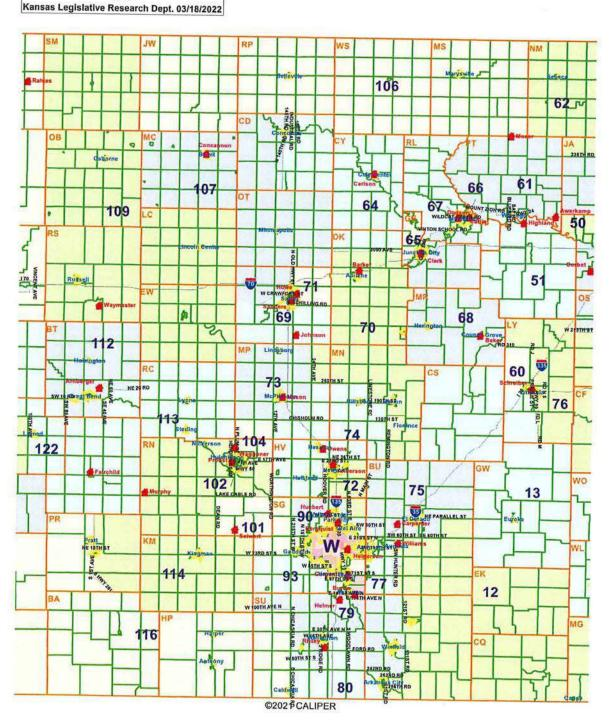
Freestate 3F for KLRD TR Voting District Citles class 1 or 2 County Interstate Highways House Incumbent Districts 0 15 30 45 Miles

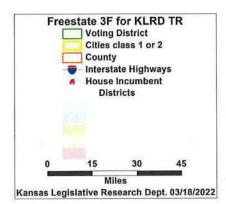
Freestate 3F for KLRD TR

NOTE: In urban areas, VTD boundaries, incumbents, and highways have been hidden so that other information can be displayed. Detailed maps of urban areas follow this statewide map.

Central Kansas Page 3 of 17

W= Wichita districts 81-101, 103,105



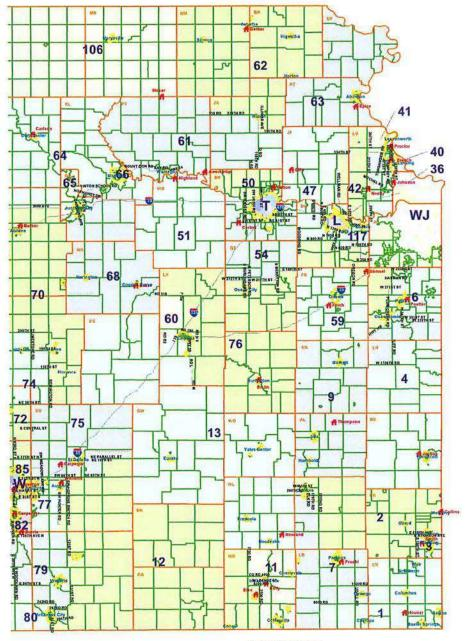


NOTE: In urban areas, VTD boundaries, incumbents, and highways have been hidden so that other information can be displayed. Detailed maps of urban areas follow this map.

Freestate 3F for KLRD TR

Eastern Kansas page 4 of 17

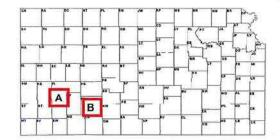
T=Topeka districts 50,52-58
L=Lawrence districts 10,42,44-47x
WJ=Wyandotte and Johnson County districts 5,8,14-37,39,43,48,49,78,108,115,121

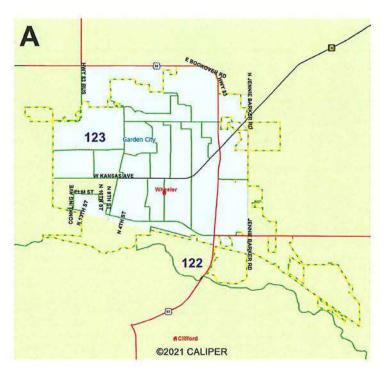


©2021 CALIPER

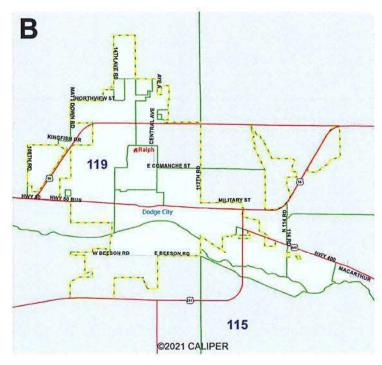
Dodge City and Garden City

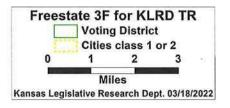
Page 5 of 17

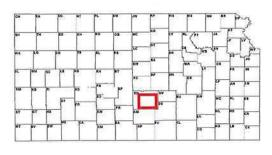


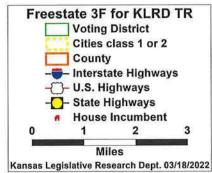




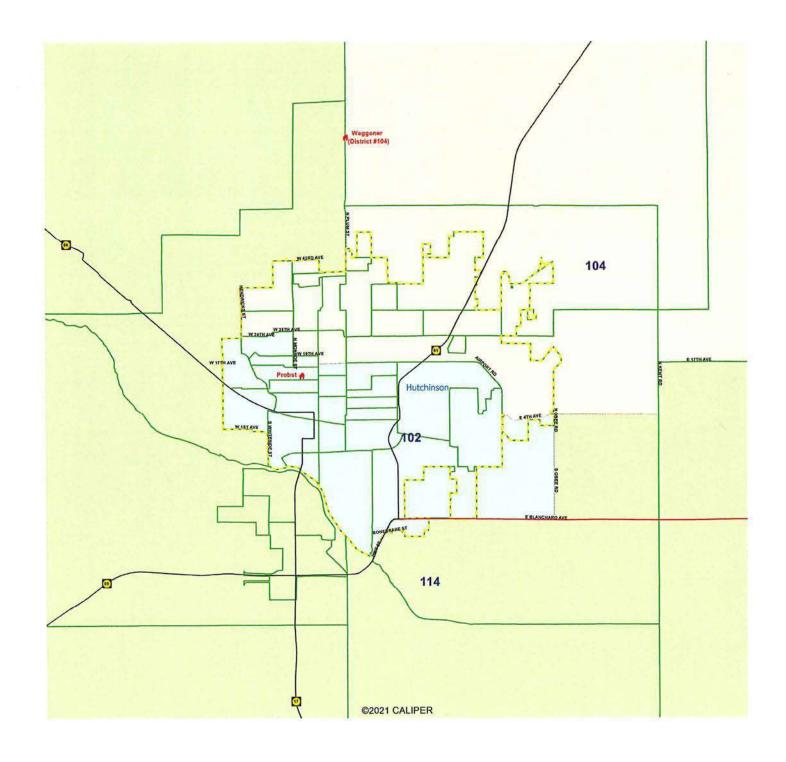


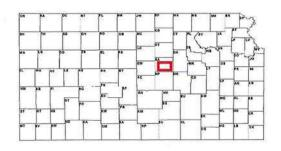


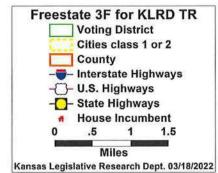




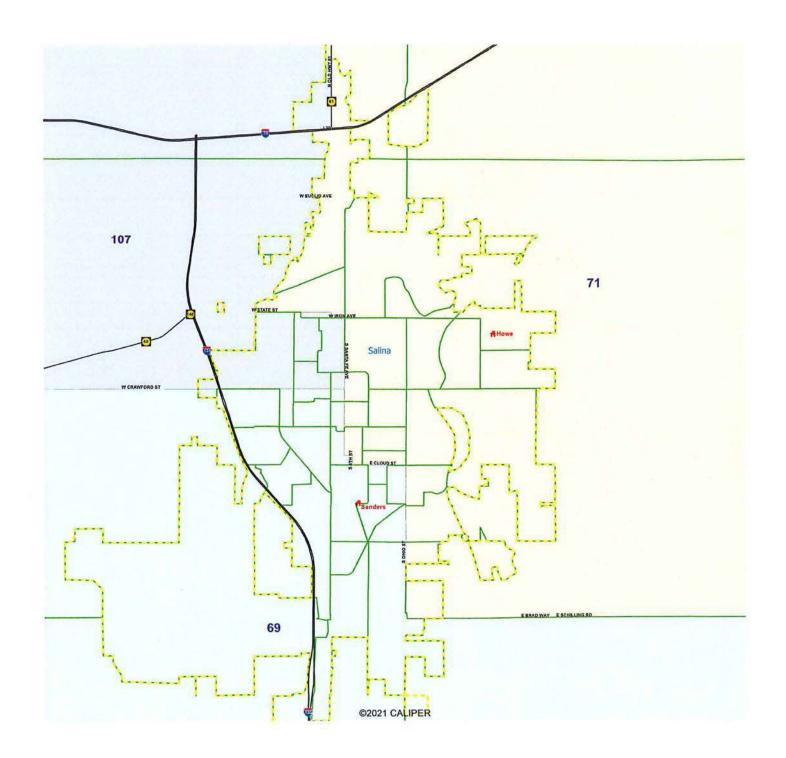
Hutchinson Page 6 of 17

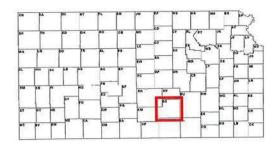


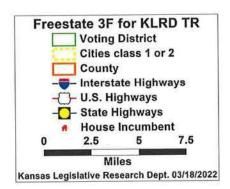




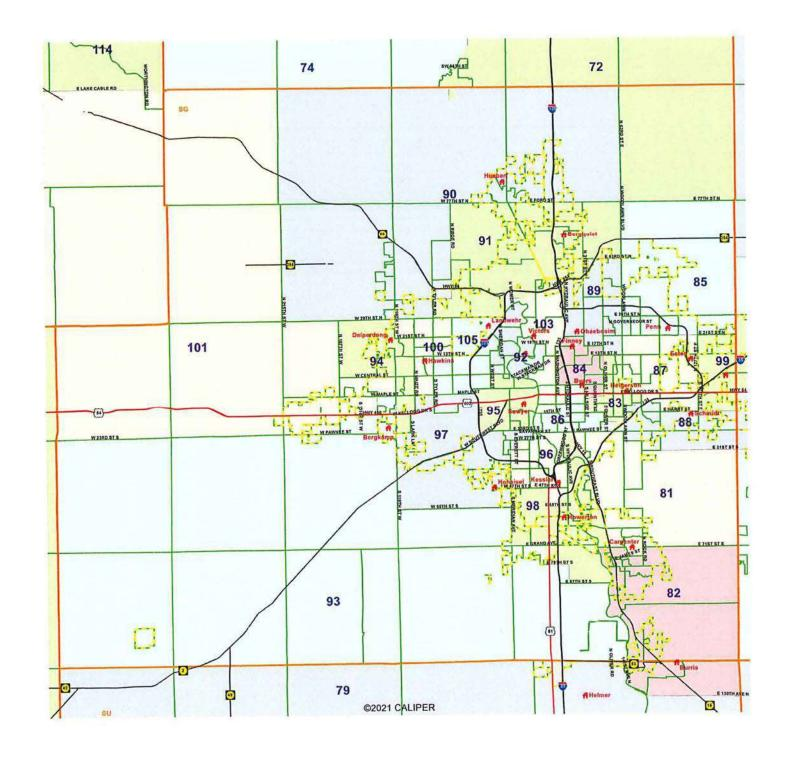
Page 7 of 17

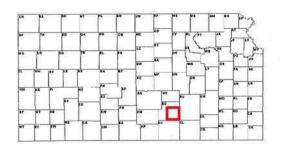


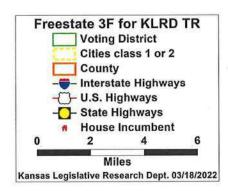




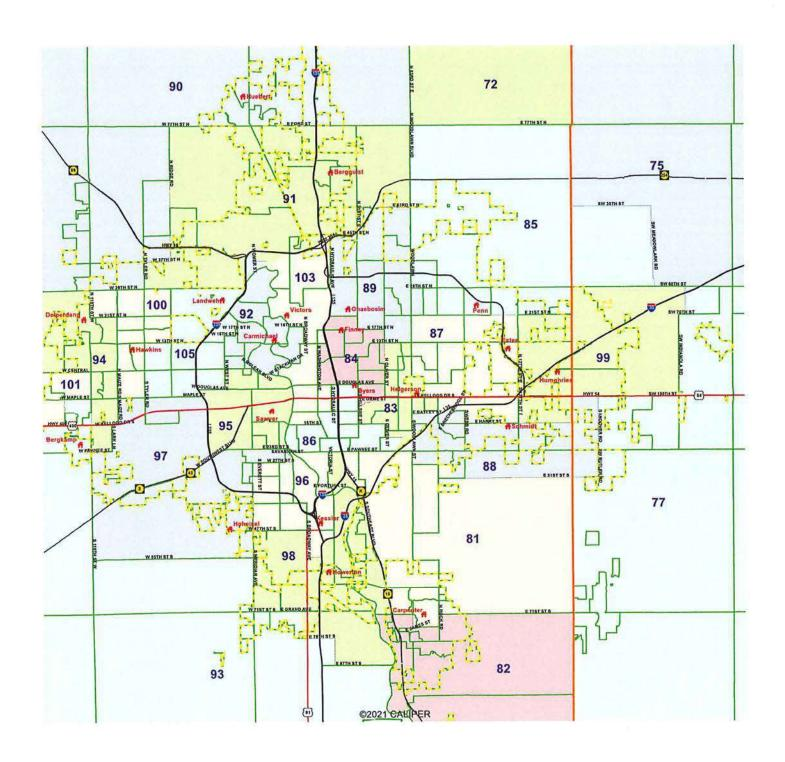
Freestate 3F for KLRD TR Sedgwick County Page 8 of 17

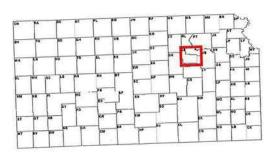


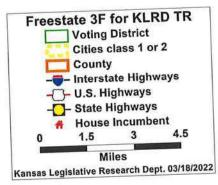




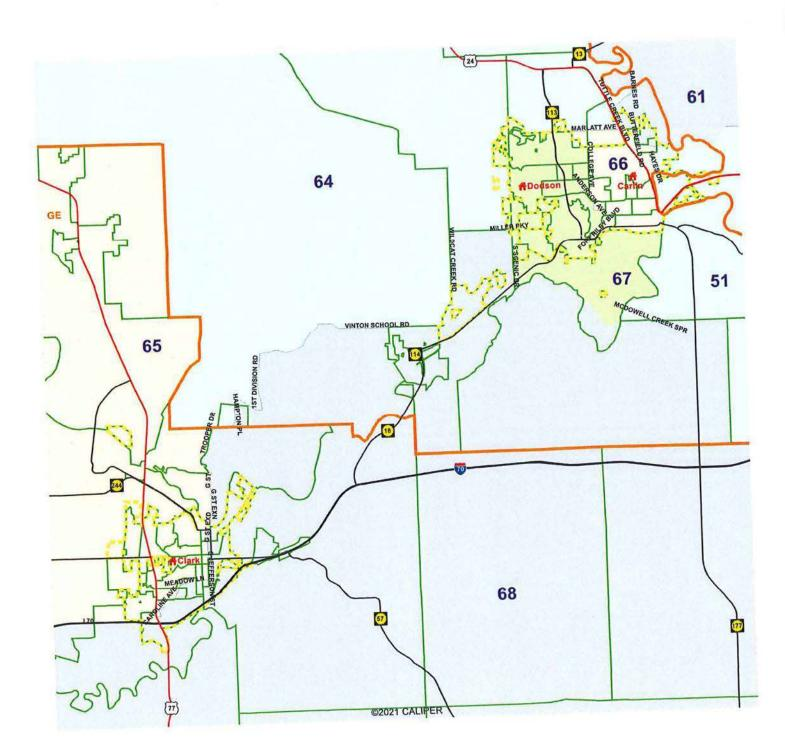
Wichita Page 9 of 17

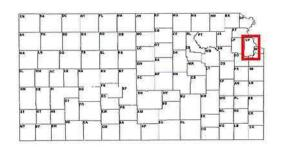


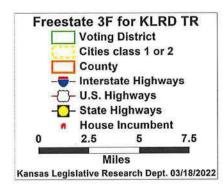




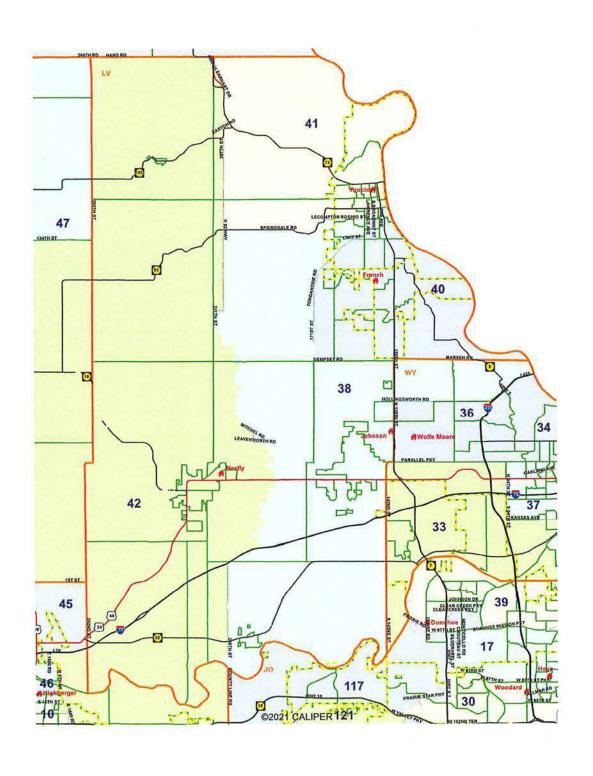
Manhattan and Junction City Page 10 of 17

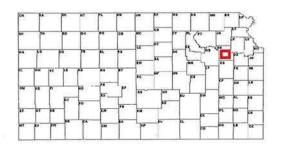


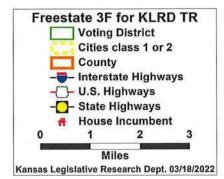




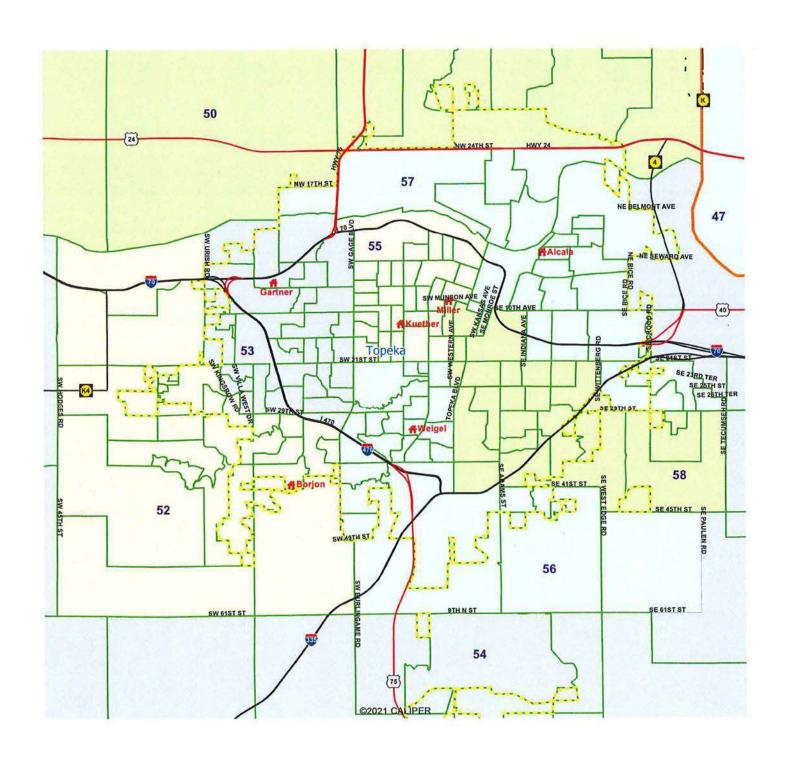
Leavenworth County Page 11 of 17

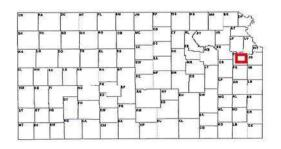


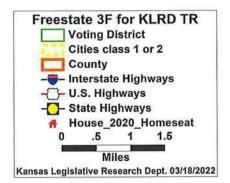




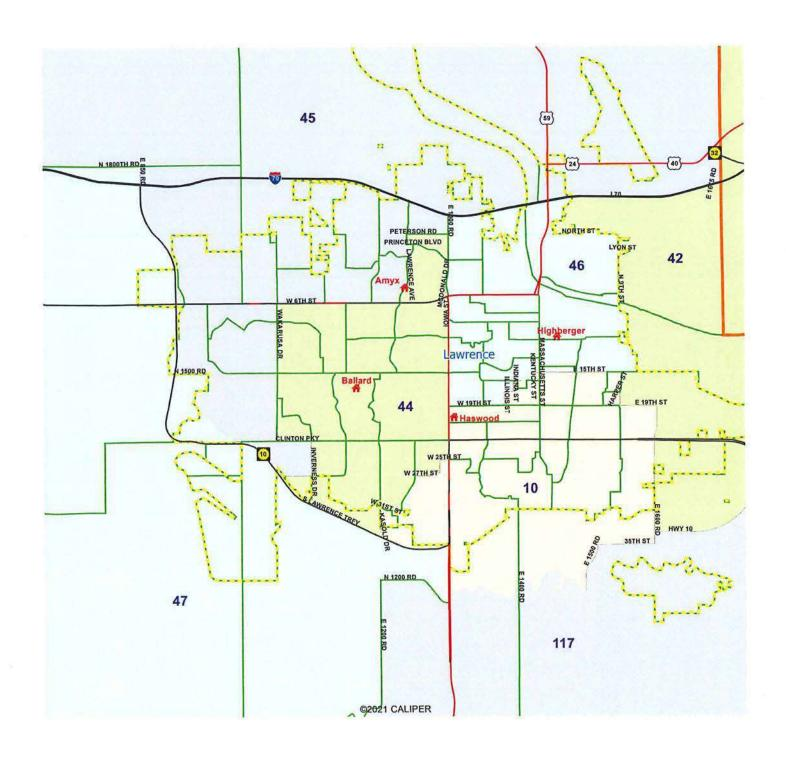
Topeka Page 12 of 17

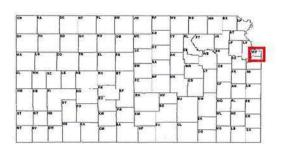






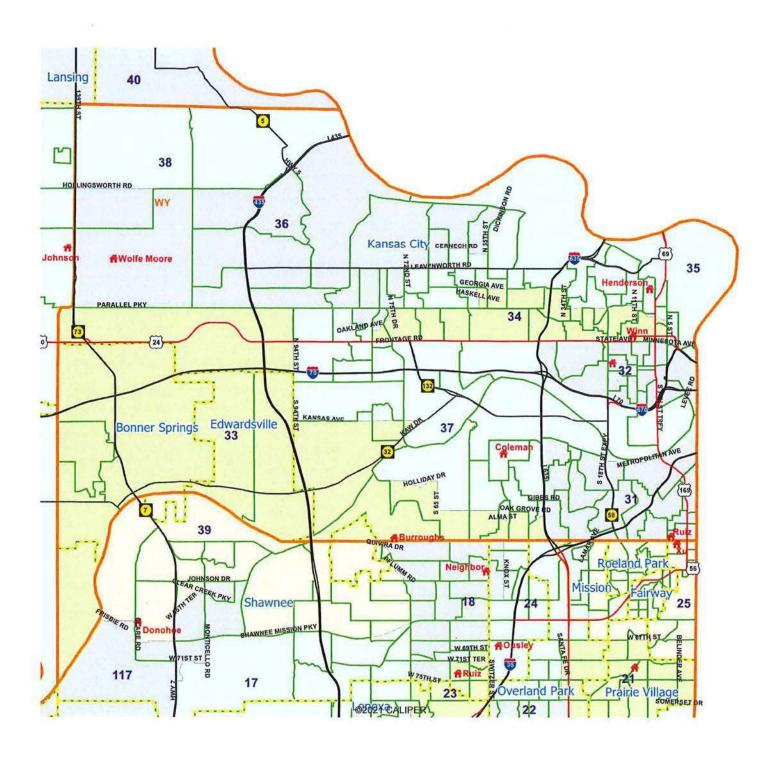
Lawrence Page 13 of 17

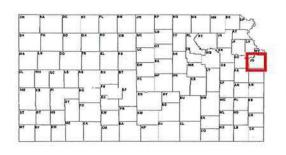


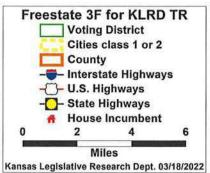




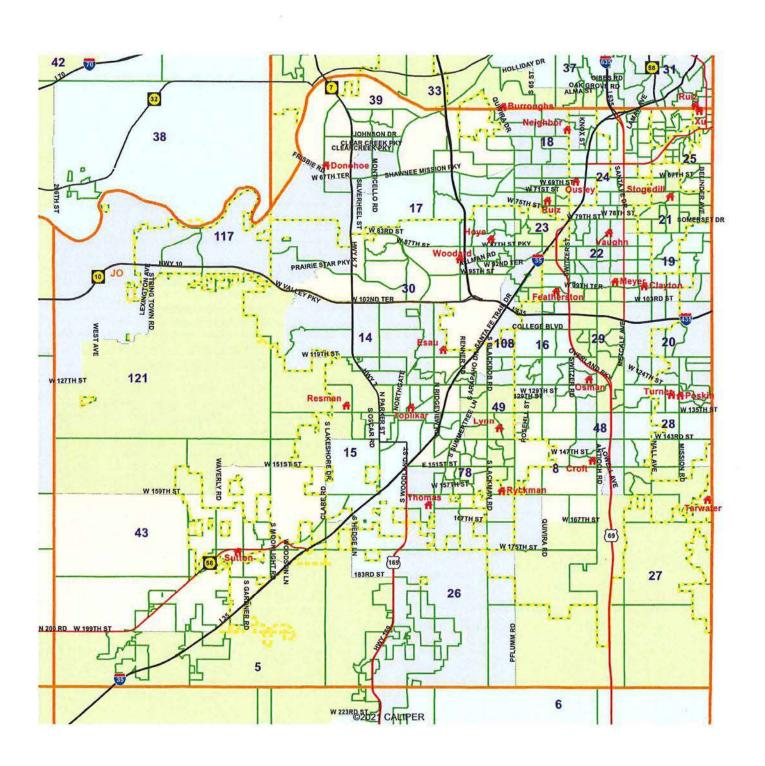
Wyandotte County Page 14 of 17



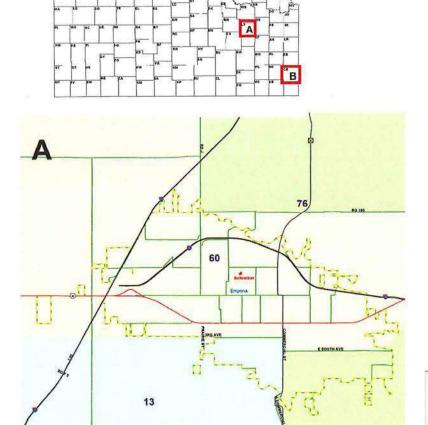


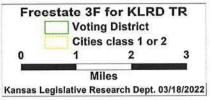


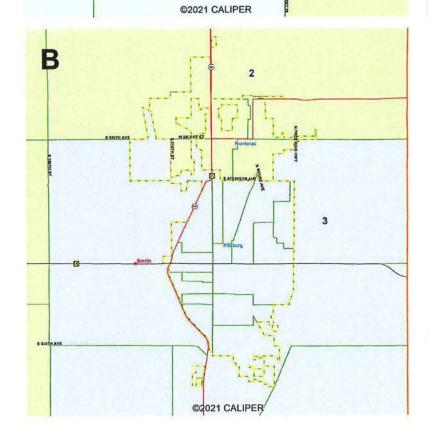
Johnson County Page 15 of 17

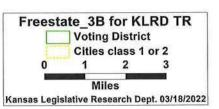



Emporia and Pittsburg Page 16 of 17



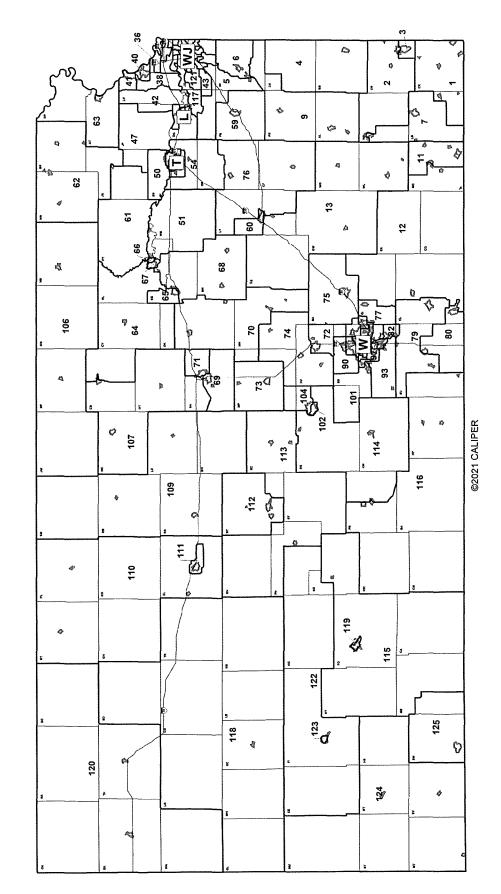








NOTE: In some urban areas, district boundaries cannot be shown at this scale. For these urban districts, see the key below the map.



W= Wichita districts 81-101, 103,105 T=Topeka districts 50,52-58 L=Lawrence districts 10,42,44-47 WJ=Wyandotte and Johnson County districts 5,8,14-37,39,43,48,49,78,108,121

User: Rep. Chris Croft

Plan Name: Freestate 3F for KLRD TR

Plan Type: House

Population Summary

Friday, March 18, 2022 12:23 PM

23,705 22,863 24,113 23,030 23,522 23,741 23,313 23,244 23,042 23,072 23,135 22,781 22,977 22,856 23,745 23,226 23,693 24,080	202 -640 610 -473 19 -401 238 -190 -259 -461 -431 -368 -722 -526 -647 242 -277 190 577	0.86% -2.72% 2.60% -2.01% 0.08% -1.71% 1.01% -0.81% -1.10% -1.96% -1.83% -1.57% -3.07% -2.24% -2.75% 1.03% -1.18% 0.81%
24,113 23,030 23,522 23,102 23,741 23,313 23,244 23,042 23,072 23,135 22,781 22,977 22,856 23,745 23,226 23,693	610 -473 19 -401 238 -190 -259 -461 -431 -368 -722 -526 -647 242 -277 190	2.60% -2.01% 0.08% -1.71% 1.01% -0.81% -1.10% -1.96% -1.83% -1.57% -3.07% -2.24% -2.75% 1.03% -1.18% 0.81%
23,030 23,522 23,102 23,741 23,313 23,244 23,042 23,072 23,135 22,781 22,977 22,856 23,745 23,226 23,693	-473 19 -401 238 -190 -259 -461 -431 -368 -722 -526 -647 242 -277 190	-2.01% 0.08% -1.71% 1.01% -0.81% -1.10% -1.96% -1.83% -1.57% -3.07% -2.24% -2.75% 1.03% -1.18% 0.81%
23,522 23,102 23,741 23,313 23,244 23,042 23,072 23,135 22,781 22,977 22,856 23,745 23,226 23,693	19 -401 238 -190 -259 -461 -431 -368 -722 -526 -647 242 -277 190	0.08% -1.71% 1.01% -0.81% -1.10% -1.96% -1.83% -1.57% -3.07% -2.24% -2.75% 1.03% -1.18% 0.81%
23,102 23,741 23,313 23,244 23,042 23,072 23,135 22,781 22,977 22,856 23,745 23,226 23,693	-401 238 -190 -259 -461 -431 -368 -722 -526 -647 242 -277 190	-1.71% 1.01% -0.81% -1.10% -1.96% -1.83% -1.57% -3.07% -2.24% -2.75% 1.03% -1.18% 0.81%
23,741 23,313 23,244 23,042 23,072 23,135 22,781 22,977 22,856 23,745 23,226 23,693	238 -190 -259 -461 -431 -368 -722 -526 -647 242 -277 190	1.01% -0.81% -1.10% -1.96% -1.83% -1.57% -3.07% -2.24% -2.75% 1.03% -1.18% 0.81%
23,741 23,313 23,244 23,042 23,072 23,135 22,781 22,977 22,856 23,745 23,226 23,693	238 -190 -259 -461 -431 -368 -722 -526 -647 242 -277 190	1.01% -0.81% -1.10% -1.96% -1.83% -1.57% -3.07% -2.24% -2.75% 1.03% -1.18% 0.81%
23,313 23,244 23,042 23,072 23,135 22,781 22,977 22,856 23,745 23,226 23,693	-259 -461 -431 -368 -722 -526 -647 242 -277 190	-1.10% -1.96% -1.83% -1.57% -3.07% -2.24% -2.75% 1.03% -1.18% 0.81%
23,042 23,072 23,135 22,781 22,977 22,856 23,745 23,226 23,693	-461 -431 -368 -722 -526 -647 242 -277 190	-1.96% -1.83% -1.57% -3.07% -2.24% -2.75% 1.03% -1.18% 0.81%
23,042 23,072 23,135 22,781 22,977 22,856 23,745 23,226 23,693	-461 -431 -368 -722 -526 -647 242 -277 190	-1.96% -1.83% -1.57% -3.07% -2.24% -2.75% 1.03% -1.18% 0.81%
23,072 23,135 22,781 22,977 22,856 23,745 23,226 23,693	-431 -368 -722 -526 -647 242 -277	-1.83% -1.57% -3.07% -2.24% -2.75% 1.03% -1.18% 0.81%
23,135 22,781 22,977 22,856 23,745 23,226 23,693	-368 -722 -526 -647 242 -277 190	-1.57% -3.07% -2.24% -2.75% 1.03% -1.18% 0.81%
22,781 22,977 22,856 23,745 23,226 23,693	-722 -526 -647 242 -277 190	-3.07% -2.24% -2.75% 1.03% -1.18% 0.81%
22,977 22,856 23,745 23,226 23,693	-526 -647 242 -277 190	-2.24% -2.75% 1.03% -1.18% 0.81%
22,856 23,745 23,226 23,693	-647 242 -277 190	-2.75% 1.03% -1.18% 0.81%
23,745 23,226 23,693	242 -277 190	1.03% -1.18% 0.81%
23,226 23,693	-277 190	-1.18% 0.81%
23,693	190	0.81%
	211	2.46%
23,650	147	0.63%
23,871	368	1.57%
23,899	396	1.68%
		2.29%
		-0.80%
		2.33%
		0.17%
		-0.71%
		-0.21%
		2.42%
		0.32%
		1.79%
		1.69%
		3.45%
		3.09%
		3.00%
		1.19%
		-1.28%
		-1.73%
	24,042 23,314 24,050 23,543 23,335 23,453 24,071 23,578 23,924 23,900 24,314 24,230 24,209 23,783 23,201 23,097	24,042 539 23,314 -189 24,050 547 23,543 40 23,335 -168 23,453 -50 24,071 568 23,578 75 23,924 421 23,900 397 24,314 811 24,230 727 24,209 706 23,783 280 23,201 -302

District	Population	Deviation	% Devn.	
39	22,663	-840	-3.57%	
40	23,973	470	2.00%	
41	23,430	-73	-0.31%	
42	23,075	-428	-1.82%	
43	23,744	241	1.03%	
44	24,346	843	3.59%	
45	23,558	55	0.23%	
46	23,753	250	1.06%	
47	22,746	-757	-3.22%	
48	23,506	3	0.01%	
49	23,860	357	1.52%	
50	23,076	-427	-1.82%	
51	22,839	-664	-2.83%	
52	23,602	99	0.42%	
53	23,144	-359	-1.53%	
54	22,912	-591	-2.51%	
55	23,517	14	0.06%	
56	23,535	32	0.14%	
57	23,487	-16	-0.07%	
58	23,516	13	0.06%	
59	22,916	-587	-2.50%	
50	22,790	-713	-3.03%	
51	23,108	-395	-1.68%	
52	23,099	-404	-1.72%	
53	23,858	355	1.51%	
54	23,186	-317	-1.35%	
55	23,511	8	0.03%	
56	24,145	642	2.73%	
67	23,696	193	0.82%	
8	23,694	191	0.81%	
59	24,131	628	2.67%	
70	22,912	-591	-2.51%	
71	24,005	502	2.14%	
72	23,363	-140	-0.60%	
73	23,632	129	0.55%	
74	22,927	-576	-2.45%	
' 5	23,998	495	2.11%	
76	23,181	-322	-1.37%	
7	24,094	591	2.51%	
'8	23,056	-447	-1.90%	
'9	23,609	106	0.45%	
30	23,973	470	2.00%	

District	Population	Deviation	% Devn.
81	23,040	-463	-1.97%
82	23,223	-280	-1.19%
83	24,120	617	2.63%
84	23,539	36	0.15%
85	23,565	62	0.26%
86	24,159	656	2.79%
87	23,768	265	1.13%
88	23,527	24	0.10%
89	24,153	650	2.77%
90	23,547	44	0.19%
91	24,248	745	3.17%
92	23,647	144	0.61%
93	22,688	-815	-3.47%
94	23,075	-428	-1.82%
95	23,956	453	1.93%
96	22,823	-680	
97			-2.89%
97 98	23,588	85	0.36%
	23,362	-141	-0.60%
99	23,491	-12	-0.05%
100	23,853	350	1.49%
101	23,265	-238	-1.01%
102	23,668	165	0.70%
103	23,991	488	2.08%
104	23,650	147	0.63%
105	23,307	-196	-0.83%
106	23,174	-329	-1.40%
107	24,305	802	3.41%
108	24,157	654	2.78%
109	23,076	-427	-1.82%
110	22,587	-916	-3.90%
111	24,121	618	2.63%
112	22,577	-926	-3.94%
113	23,990	487	2.07%
114	23,846	343	1.46%
115	23,901	398	1.69%
116	23,588	85	0.36%
117	23,087	-416	-1.77%
118	23,583	80	0.34%
119	23,670	167	0.71%
120	23,310	-193	-0.82%
121	23,004	-499	-2.12%
122	22,931	-572	-2.43%

District	Population	Deviation	% Devn.
123	22,957	-546	-2.32%
124	23,685	182	0.77%
125	23,208	-295	-1.26%

Total Population:

2,937,880

Ideal District Population:

23,503

Summary Statistics:

Population Range:

22,577 to 24,346

Ratio Range:

0.08

Absolute Range:

-926 to 843

Absolute Overall Range:

1,769

Relative Range:

-3.00% to 3.59%

Relative Overall Range:

7.53%

Absolute Mean Deviation:

376.50

Relative Mean Deviation:

1.60%

Standard Deviation:

445.80

User: Rep. Chris Croft Plan Name: Freestate 3F for KLRD TR Plan Type: House

Measures of Compactness Report

Friday, March 18, 2022

12:25 PM

Reock							0.42	0.43	0.62	0.49	0.30	0.58	0.36	0.51	0.32	0.58	0.47	0.52
	Sum	Min	Max	Mean	Std. Dev.	District	-	2	ĸ	4	S	9	7	60	6	01	1	12

Page 2 of 10

¥1															
	Reock	N/A	0.16	0.64	0.45	0.11	Reock	0.36	0.44	0.39	0.37	0.43	0.52	0.49	0.52
		Sum	Min	Max	Mean	Std. Dev.	District	52	4	51	16	17	18	19	20

0.59

22

0.29

0.46

0.60

25

56

0.54

27

Page 3 of 10

Measures of Compactness Report																						
of Compac	Reock	N/A	0.16	0.64	0.45	0.11	Reock	0.45	0.36	0.31	0.50	0.38	0.28	0.16	0.33	0.32	0.31	0.34	0.30	0.43	0.57	0.32
Measures		Sum	Min	Max	Mean	Std. Dev.	District	28	59	30	31	32	33	34	35	36	37	38	39	40	14	42

Measures of Compactness Report

Page 4 of 10

Reock	N/A	0.16	0.64	0.45	0.11	Reock	0.38	0.47	0.39	0.61	0.47	0.25	0.42	0.42	0.54	0.46	0.61	0.53	0.62	0.38	0.25
	Sum	Min	Max	Mean	Std. Dev.	District	43	44	45	46	47	48	49	20	51	52	23	54	55	26	22

Page 5 of 10

Reock	N/A	0.16	0.64	0.45	0.11	Reock	0.37	0.61	0.46	0.47	0.61	0.48	0.49	0.45	0.46	0.45	0.54	0.45	0.35	0.63	0.52
	Sum	Min	Max	Mean	Std. Dev.	District	28	29	09	19	62	63	64	99	99	29	89	69	70	F	72

0.56

84

0.54

85

0.38

98

0.57

87

Page 6 of 10

less Report																		
Measures of Compactness Report	Reock	N/A	0.16	0.64	0.45	0.11	Reock	0.64	0.51	0.59	0.48	0.46	0.45	0.32	0.42	0.47	0.54	0.41
Measures		Sum	Min	Max	Mean	Std. Dev.	District	73	74	75	92	11	78	79	80	81	82	83

	ī	3	ı	ţ
	E	ž	l	į
:	t	×	ľ	å
•	1	ä		Š
	į	v	i	
1	Ę	Ė	į	
1	Ē	á	i	

Reock	N/A	0.16	0.64	0.45	0.11	Reock	0.32	0.57	0.44	0.41	0.44	0.36	0.35	0.64	0.58	0.57	0.40	0.48	0.42	0.43	0.41
	Sum	Min	Max	Mean	Std. Dev.	District	88	88	06	91	92	93	94	95	96	26	86	66	100	101	102

Page 8 of 10

Measures of Compactness Report																						
of Compact	Reock	N/A	0.16	0.64	0.45	0.11	Reock	0.25	0.59	0.44	0.28	0.47	0.25	0.37	0.47	0.35	0.63	0.38	09.0	0.48	0.37	0.19
Measures		Sum	Min	Max	Mean	Std. Dev.	District	103	104	105	106	107	108	109	110	111	112	113	114	115	116	711

Measures of Compactness Report

Page 9 of 10

Reock	N/A	0.16	0.64	0.45	0.11	Reock	0.48	0.28	0.45	0.48	0.24	0.57	0.51	0.59
	Sum	Min	Max	Mean	Std. Dev.	District	118	119	120	121	122	123	124	125

Page 10 of 10

Measures of Compactness Report

Measures of Compactness Summary

Reock

The measure is always between 0 and 1, with 1 being the most compact.

User: Rep. Chris Croft

Plan Name: Freestate 3F for KLRD TR

Plan Type: House

Districts & Their Incumbents

District	h 18, 2022 Name		Party	Previous District
1	Name	Michael Houser	Republican	1
2		Kenneth Collins	Republican	2
3		Chuck Smith	Republican	3
4		Trevor Jacobs	Republican	4
5		Mark Samsel	Republican	5
6		Samantha M. Poetter	Republican	6
7		Richard Proehl	Republican	7
3		Chris Croft	Republican	8
9		Kent Thompson	Republican	9
10		Christina Haswood	Democrat	10
11		Jim Kelly	Republican	11
12		Doug Blex	Republican	12
13		Joe Newland	Republican	13
14		Charlotte Esau	Republican	14
15		John Toplikar	Republican	15
16		Linda Featherston	Democrat	16
17		Jo Ella Hoye	Democrat	17
18		Cindy Neighbor	Democrat	18
19		Stephanie Clayton	Democrat	19
20		Mari-Lynn Poskin	Democrat	20
21		Jerry Stogsdill	Democrat	21
22		Lindsay Vaughn	Democrat	22
23		Susan Ruiz	Democrat	23
24		Jarrod Ousley	Democrat	24
25		Rui Xu	Democrat	25
26		Adam Thomas	Republican	26
27		Sean Tarwater	Republican	27
28		Carl Turner	Republican	28
29		Heather Meyer	Democrat	29
30				
31		Louis Ruiz	Democrat	31
32		Pam Curtis	Democrat	32
33		Tom Burroughs	Democrat	33
34		Valdenia Winn	Democrat	34
35		Broderick Henderson	Democrat	35
36		Kathy Wolfe Moore	Democrat	36
37		Aaron Coleman	Democrat	37
38		Timothy Johnson	Republican	38
39		Owen Donohoe	Republican	39

District	Name		Party	Previous District
10		David French	Republican	40
11		Pat Proctor	Republican	41
2		Lance W. Neelly	Republican	42
3		Bill Sutton	Republican	43
4		Barbara Ballard	Democrat	44
5		Mike Amyx	Democrat	45
6		Dennis Highberger	Democrat	46
7		Ronald Ellis	Republican	47
8		Dan Osman	Democrat	48
9		Ron Ryckman	Republican	78
9		Megan Lynn	Republican	49
)		Fred Patton	Republican	50
1		Ron Highland	Republican	51
2		Jesse Borjon	Republican	52
3		Jim Gartner	Democrat	53
4		Ken Corbet	Republican	54
5		Annie Kuether	Democrat	55
6		Virgil Weigel	Democrat	56
7		John Alcala	Democrat	57
8		Vic Miller	Democrat	58
9		Blaine Finch	Republican	59
0		Mark Schreiber	Republican	60
1		Francis Awerkamp	Republican	61
2		Randy Garber	Republican	62
3		John Eplee	Republican	63
4		Suzi Carlson	Republican	64
5		Lonnie Clark	Republican	65
5		Sydney Carlin	Democrat	66
7		Michael Dodson	Republican	67
8		Dave Baker	Republican	68
9		Steven Johnson	Republican	108
9		Clarke Sanders	Republican	69
0		John Barker	Republican	70
1		Steven K. Howe	Republican	71
2		Avery Anderson	Republican	72
3		Les Mason	Republican	73
4		Stephen Owens	Republican	74
5		Will Carpenter	Republican	75
6		Eric Smith	Republican	76
7		Kristey Williams	Republican	77
8				
9		Cheryl Helmer	Republican	79
30		Bill Rhiley	Republican	80

Districts & Their Incumbents

District	Name		Party	Previous District
81	or ne monetel et	Blake Carpenter	Republican	81
82		Jesse Burris	Republican	82
83		Henry Helgerson	Democrat	83
84		Gail Finney	Democrat	84
85		Patrick Penn	Republican	85
86		Stephanie Byers	Democrat	86
87		Susan Estes	Republican	87
88		Chuck Schmidt	Democrat	88
89		KC Ohaebosim	Democrat	89
90		Steve Huebert	Republican	90
91		Emil Bergquist	Republican	91
92		John Carmichael	Democrat	92
93		Brian Bergkamp	Republican	93
94		Leo Delperdang	Republican	94
95		Tom Sawyer	Democrat	95
96		Tom Kessler	Republican	96
97		Nick Hoheisel	Republican	97
98		Cyndi Howerton	Republican	98
99		Susan Humphries	Republican	99
100		Daniel Hawkins	Republican	100
101		Joe Seiwert	Republican	101
102		Jason Probst	Democrat	102
103		Ponka-We Victors	Democrat	103
104		Paul Waggoner	Republican	104
105		Brenda Landwehr	Republican	105
106		Lisa Moser	Republican	106
107		Susan Concannon	Republican	107
108		Brandon Woodard	Democrat	30
109		Troy Waymaster	Republican	109
110		Ken Rahjes	Republican	110
111		Barbara Wasinger	Republican	111
112		Tory Marie Arnberger	Republican	112
113		Brett Fairchild	Republican	113
114		Michael Murphy	Republican	114
115		Boyd Orr	Republican	115
116		Kyle Hoffman	Republican	116
117				
118		Jim Minnix	Republican	118
118		Tatum Lee	Republican	117
119		Bradley Ralph	Republican	119
120		Adam Smith	Republican	120
121		John Resman	Republican	121
122		Bill Clifford	Republican	122

Name	Party	Previou	ıs District
John Wheeler	Republican	123	
Marty Long	Republican	124	
Shannon Francis	Republican	125	
Districts with No Incumbent:		6 3 0	
	John Wheeler Marty Long Shannon Francis Incumbents in District with more Districts with No Incumbent: Districts with Incumbents of more	John Wheeler Republican Marty Long Republican Shannon Francis Republican Incumbents in District with more than one Incumbent: Districts with No Incumbent: Districts with Incumbents of more than one party:	John Wheeler Republican 123 Marty Long Republican 124 Shannon Francis Republican 125 Incumbents in District with more than one Incumbent: 6 Districts with No Incumbent: 3 Districts with Incumbents of more than one party: 0

User: Rep. Chris Croft

Plan Name: Freestate 3F for KLRD TR

Plan Type: House

Political Subdivision Splits Between Districts

Friday, March 18, 2022 12:24 PM

Number of subdivisions not split:

County 67 Voting District 3,887

Number of subdivisions split into more than one district:

County 38

Voting District 353

Number of splits involving no population:

County 0
Voting District 104

Split Counts

County

Cases where an area is split among 2 Districts: 22
Cases where an area is split among 3 Districts: 4
Cases where an area is split among 4 Districts: 5
Cases where an area is split among 6 Districts: 1
Cases where an area is split among 7 Districts: 1
Cases where an area is split among 8 Districts: 2
Cases where an area is split among 9 Districts: 1
Cases where an area is split among 24 Districts: 1
Cases where an area is split among 27 Districts: 1

Voting District

Cases where an area is split among 2 Districts: 322 Cases where an area is split among 3 Districts: 30 Cases where an area is split among 4 Districts: 1

County	Voting District	District	Population
Split Counties:			
Barton KS		112	22,577
Barton KS		113	2,916
Butler KS		12	4,776
Butler KS		72	661
Butler KS		75	23,998
Butler KS		77	24,094
Butler KS		85	491
Butler KS		88	1,105
Butler KS		99	12,255
Cloud KS		64	2,425
Cloud KS		107	6,607
Cowley KS		12	4,083
Cowley KS		79	16,070
Cowley KS		80	14,396
Crawford KS		2	14,859

	2022 50000
3	24,113
64	940
70	17,462
5	8,754
10	23,042
42	7,614
43	510
44	24,346
45	23,558
46	23,753
47	3,248
	3,960
	2,829
	78
	4,813
	24,121
	15,513
	22,957
	10,617
	23,670
	3,080
	22,916
	23,511
	13,228
	21,989
	12,035
	3,526
	6,388
	3,318
	2,396
	15,972
	5,356
8	23,313
14	22,977
	22,856
	23,745
	23,226
	23,693
	24,080
	23,650
	23,87
	23,899
	24,042
	23,314
	24,050
	20,74
	23,33
	\$ 10 42 43 44 44 45 46 47 117 115 122 110 111 122 123 115 119 5 59 65 68 72 74 47 61 62 42 47

County	Voting District	District	Population
Johnson KS		28	23,453
Johnson KS		29	24,071
Johnson KS		30	23,578
Johnson KS		39	22,663
Johnson KS		43	23,234
Johnson KS		48	23,506
Johnson KS		49	23,860
Johnson KS		78	23,056
Johnson KS		108	24,157
Johnson KS		117	19,127
Johnson KS		121	23,004
Labette KS		1	4,343
Labette KS		7	15,841
Leavenworth KS		38	21,413
Leavenworth KS		40	23,973
Leavenworth KS		41	23,430
Leavenworth KS		42	13,065
Linn KS		4	8,670
Linn KS		9	921
Lyon KS		13	2,454
Lyon KS		60	22,790
Lyon KS		76	6,935
Marion KS		70	5,194
Marion KS		74	6,629
McPherson KS		70	256
McPherson KS		73	23,632
McPherson KS		74	4,263
McPherson KS		104	2,072
Meade KS		115	2,811
Meade KS		125	1,244
Miami KS		5	6,332
Miami KS		6	23,102
Miami KS		9	1,961
Miami KS		26	2,796
Montgomery KS		11	23,072
Montgomery KS		12	8,414
Neosho KS		2	8,004
Neosho KS		7	7,900
Osage KS		54	7,880
Osage KS		76	7,886
Pawnee KS		113	4,619
Pawnee KS		122	1,634
Pottawatomie KS		51	12,876
Pottawatomie KS		61	12,472
Pratt KS		114	3,233
Pratt KS		116	5,924
Reno KS		101	3,509
Mello No		10.1	3,303

County	Voting District	District	Population
Reno KS		102	23,668
Reno KS		104	21,578
Reno KS		114	13,143
Riley KS		51	3,086
Riley KS		61	4,248
Riley KS		64	11,704
Riley KS		66	24,145
Riley KS		67	23,696
Riley KS		68	5,080
Saline KS		69	24,131
Saline KS		71	24,005
Saline KS		107	6,167
Sedgwick KS		72	713
Sedgwick KS		81	23,040
Sedgwick KS		82	21,759
Sedgwick KS		83	24,120
Sedgwick KS		84	23,539
Sedgwick KS		85	23,074
Sedgwick KS		86	24,159
Sedgwick KS		87	23,768
Sedgwick KS		88	22,422
Sedgwick KS		89	24,153
Sedgwick KS		90	23,547
Sedgwick KS		91	24,248
Sedgwick KS		92	23,647
Sedgwick KS		93	22,688
Sedgwick KS		94	23,075
Sedgwick KS		95	23,956
Sedgwick KS		96	22,823
Sedgwick KS		97	23,588
Sedgwick KS		98	23,362
Sedgwick KS		99	11,236
Sedgwick KS		100	23,853
Sedgwick KS		101	19,756
Sedgwick KS	6	103	23,991
Sedgwick KS		105	23,307
Shawnee KS		50	23,076
Shawnee KS		52	23,602
Shawnee KS		53	23,144
Shawnee KS		54	15,032
Shawnee KS		55	23,517
Shawnee KS		56	23,535
Shawnee KS		57	
Shawnee KS		- 58	23,487
Sumner KS		50	23,516
			7,539
			9,577 1,464
Sumner KS Sumner KS Sumner KS		79 80 82	

County	Voting District	District	Population
Sumner KS		116	3,802
Wyandotte KS		31	23,924
Wyandotte KS		32	23,900
Wyandotte KS		33	24,314
Wyandotte KS		34	24,230
Wyandotte KS		35	24,209
Wyandotte KS		36	23,783
Wyandotte KS		37	23,201
Wyandotte KS		38	1,684
Split VTDs:			
Barton KS	Lakin Township	112	67
Barton KS	Lakin Township	113	2,195
Butler KS	Andover City Ward 2	77	0
Butler KS	Andover City Ward 2	88	0
Butler KS	Andover City Ward 2	99	4,457
Butler KS	Andover City Ward 3	77	1,341
Butler KS	Andover City Ward 3	88	954
Butler KS	Benton Township/City	75	1,839
Butler KS	Benton Township/City	85	491
Butler KS	Bruno Township 385 99	77	286
Butler KS	Bruno Township 385 99	88	29
Butler KS	Bruno Township 385 99	99	360
Butler KS	Douglass Township/City	12	197
Butler KS	Douglass Township/City	77	1,822
Butler KS	Pleasant Township	77	2,239
Butler KS	Pleasant Township	88	114
Butler KS	Prospect Township	12	0
Butler KS	Prospect Township	75	2,262
Butler KS	Walnut Township	12	267
Butler KS	Walnut Township	77	409
Cloud KS	Center Township	64	107
Cloud KS	Center Township	107	75
	ar access	64	
Cloud KS	East Lincoln		175
Cloud KS Cloud KS	East Lincoln	107 64	18
	Sibley Township		77
Cloud KS	Sibley Township	107	72
Cloud KS	West Meredith	64	17
Cloud KS	West Meredith	107	25
Cowley KS	East Bolton	12	278
Cowley KS	East Bolton	80	0
Cowley KS	East Creswell	12	598
Cowley KS	East Creswell	80	715
Cowley KS	Fairview Township	12	O
Cowley KS	Fairview Township	79	281
Dickinson KS	Buckeye Township	64	66
Dickinson KS	Buckeye Township	70	383
Dickinson KS	Hayes Township	64	36

County	Voting District	District	Population
Dickinson KS	Hayes Township	70	222
Dickinson KS	Noble Township	64	51
Dickinson KS	Noble Township	70	1,812
Dickinson KS	Willowdale Township	64	48
Dickinson KS	Willowdale Township	70	235
Douglas KS	East Wakarusa Precinct 65 H10	10	9
Douglas KS	East Wakarusa Precinct 65 H10	42	.55
Douglas KS	East Wakarusa Precinct 65 H10	117	730
Douglas KS	Grant Township Precinct 55 S3 H45	42	0
Douglas KS	Grant Township Precinct 55 S3 H45	45	194
Douglas KS	Grant Township Precinct 55 S3 H46	42	116
Douglas KS	Grant Township Precinct 55 S3 H46	45	0
Douglas KS	Kanwaka Township Precinct 56 S19	45	0
Douglas KS	Kanwaka Township Precinct 56 S19	47	1,204
Douglas KS	Kanwaka Township Precinct 56 S2	45	107
Douglas KS	Kanwaka Township Precinct 56 S2	47	9
Douglas KS	Lawrence Precinct 05	44	1,222
Douglas KS	Lawrence Precinct 05	45	0
Douglas KS	Lawrence Precinct 05	46	0
Douglas KS	Lawrence Precinct 11	44	1,182
Douglas KS	Lawrence Precinct 11	46	0
Douglas KS	Lawrence Precinct 14	10	2,815
Douglas KS	Lawrence Precinct 14	44	1,000
Douglas KS	Lawrence Precinct 17	10	26
Douglas KS	Lawrence Precinct 17	44	1,870
Douglas KS	Lawrence Precinct 25	10	340
Douglas KS	Lawrence Precinct 25	46	2,434
Douglas KS	Lawrence Precinct 26	10	1,002
Douglas KS	Lawrence Precinct 26	46	272
Douglas KS	Lawrence Precinct 33	10	1,005
Douglas KS	Lawrence Precinct 33	46	120
Douglas KS	Lawrence Precinct 35 S2	10	918
Douglas KS	Lawrence Precinct 35 S2	46	729
Douglas KS	Lawrence Precinct 38	10	2,219
Douglas KS	Lawrence Precinct 38	42	465
Douglas KS	Lawrence Precinct 46 S3	44	2,202
Douglas KS	Lawrence Precinct 46 S3	45	1,587

Population	District	Voting District	County
2,302	45	Lawrence Precinct 49	Douglas KS
370	47	Lawrence Precinct 49	Douglas KS
560	10	Lawrence Precinct 77	Douglas KS
1,142	42	Lawrence Precinct 77	Douglas KS
2,205	5	Northeast Baldwin Precinct 61	Douglas KS
351	43	Northeast Baldwin Precinct 61	Douglas KS
0	42	South Eudora Precinct 53 H42 City	Douglas KS
828	117	South Eudora Precinct 53 H42 City	Douglas KS
0	42	South Eudora Precinct 53 H42 Twp	Douglas KS
224	117	South Eudora Precinct 53 H42 Twp	Douglas KS
366	5	Vinland Precinct 63	Douglas KS
159	43	Vinland Precinct 63	Douglas KS
602	117	Vinland Precinct 63	Douglas KS
9	10	West Wakarusa Precinct 66 S3 H10	Douglas KS
0	47	West Wakarusa Precinct 66 S3 H10	Douglas KS
208	117	West Wakarusa Precinct 66 S3 H10	Douglas KS
0	10	West Wakarusa Precinct 66 S3 H45	Douglas KS
1	44	West Wakarusa Precinct 66 S3 H45	Douglas KS
0	45	West Wakarusa Precinct 66 S3 H45	Douglas KS
76	5	Willow Springs Township Precinct 67 S3 H45	Douglas KS
71	117	Willow Springs Township Precinct 67 S3 H45	Douglas KS
9	110	East Big Creek Township	Ellis KS
1,138	111	East Big Creek Township	Ellis KS
221	110	Herzog Township	Ellis KS
57	111	Herzog Township	Ellis KS
50	110	North Big Creek Township H111	Ellis KS
596	111	North Big Creek Township H111	Ellis KS
169	110	Victoria Township	Ellis KS
635	111	Victoria Township	Ellis KS
110	110	West Big Creek Township	Ellis KS
15	111	West Big Creek Township	Ellis KS
559	122	Garden City Ward 1 123.1	Finney KS
1,003	123	Garden City Ward 1 123.1	Finney KS

County	Voting District	District	Population
Finney KS	Garden City Ward 2	122	2,303
Finney KS	Garden City Ward 2	123	31
Finney KS	Garden City Ward 6 122.1	122	195
Finney KS	Garden City Ward 6 122.1	123	13
Finney KS	Garden City Ward 6 123.1	122	2,184
Finney KS	Garden City Ward 6 123.1	123	1,735
Finney KS	Jennie Barker 122.1	122	1,153
Finney KS	Jennie Barker 122.1	123	45
Finney KS	Mack 122.1	122	1,462
Finney KS	Mack 122.1	123	0
Ford KS	Dodge City Precinct 01	115	2,273
Ford KS	Dodge City Precinct 01	119	2,646
Ford KS	Dodge City Precinct 02	115	0
Ford KS	Dodge City Precinct 02	119	3,282
Ford KS	Dodge City Precinct 03	115	0
Ford KS	Dodge City Precinct 03	119	4,458
Ford KS	Dodge City Precinct 04	115	223
Ford KS	Dodge City Precinct 04	119	4,656
Ford KS	Dodge City Precinct 06	115	2,056
Ford KS	Dodge City Precinct 06	119	2,428
Ford KS	Dodge City Precinct 06 H115	115	0
Ford KS	Dodge City Precinct 06 H115	119	62
Ford KS	Dodge Township H115	115	509
Ford KS	Dodge Township H115	119	23
Ford KS	Dodge Township Ward 3	115	8
Ford KS	Dodge Township Ward 3	119	72
Ford KS	Enterprise Township H119	115	9
Ford KS	Enterprise Township H119	119	164
Ford KS	Grandview Township Ward 2	115	46
Ford KS	Grandview Township Ward 2	119	97
Geary KS	Fort Riley Precinct A	65	2,244
Geary KS	Fort Riley Precinct A	68	0
Geary KS	Fort Riley Precinct B	65	2,193
Geary KS	Fort Riley Precinct B	68	3,982
Geary KS	Junction City Ward 1 Precinct 2	65	470
Geary KS	Junction City Ward 1 Precinct 2	68	189
Geary KS	Junction City Ward 1 Precinct 3	65	451
Geary KS	Junction City Ward 1 Precinct 3	68	500
Geary KS	Junction City Ward 1 Precinct 5	65	303

County	Voting District	District	Population
Geary KS	Junction City Ward 1 Precinct 5	68	591
Geary KS	Junction City Ward 1 Precinct 6 Part 2	65	896
Geary KS	Junction City Ward 1 Precinct 6 Part 2	68	591
Geary KS	Junction City Ward 1 Precinct 7	65	641
Geary KS	Junction City Ward 1 Precinct 7	68	1,126
Geary KS	Junction City Ward 2 Precinct 1	65	163
Geary KS	Junction City Ward 2 Precinct 1	68	291
Geary KS	Junction City Ward 3 Precinct 1	65	393
Geary KS	Junction City Ward 3 Precinct 1	68	451
Geary KS	Junction City Ward 4 Precinct 4	65	593
Geary KS	Junction City Ward 4 Precinct 4	68	150
Geary KS	Smokey Hill Township Precinct 5	65	299
Geary KS	Smokey Hill Township Precinct 5	68	62
Geary KS	Smoky Hill Precinct 6	65	0
Geary KS	Smoky Hill Precinct 6	68	105
Harvey KS	Macon Township	72	117
Harvey KS	Macon Township	74	381
Harvey KS	Newton City Ward 4	72	1,808
Harvey KS	Precinct 2	12	1,000
Harvey KS	Newton City Ward 4 Precinct 2	74	0
Harvey KS	Newton Township Part A	72	7
Harvey KS	Newton Township Part A	74	9
Harvey KS	Newton Township Part B	72	252
Harvey KS	Newton Township Part B	74	45
Harvey KS	Sedgwick Township	72	121
Harvey KS	Sedgwick Township	74	218
Jackson KS	Franklin Township	61	456
Jackson KS	Franklin Township	62	447
Jackson KS	Holton Ward 1	61	1,106
Jackson KS	Holton Ward 1	62	1,100
Jackson KS	Jefferson Township	61	0
	Jefferson Township	62	528
Jackson KS		42	
Jefferson KS	Sarcoxie Township		760
Jefferson KS	Sarcoxie Township	47	226
Jefferson KS	Union Township	42	1,636

County	Voting District	District	Population
Jefferson KS	Union Township	47	54
Johnson KS	Aubry Township 0-03	26	122
Johnson KS	Aubry Township 0-03	27	746
Johnson KS	De Soto 0-02	117	1,496
Johnson KS	De Soto 0-02	121	16
Johnson KS	De Soto 0-03	117	1,431
Johnson KS	De Soto 0-03	121	305
Johnson KS	Edgerton 0-01	5	1,720
Johnson KS	Edgerton 0-01	43	C
Johnson KS	Edgerton 0-06	5	7
Johnson KS	Edgerton 0-06	43	5
Johnson KS	Gardner 0-02	5	21
Johnson KS	Gardner 0-02	43	912
Johnson KS	Gardner 0-03	5	1,950
Johnson KS	Gardner 0-03	43	1,344
Johnson KS	Gardner 0-06	43	2,943
Johnson KS	Gardner 0-06	121	(
Johnson KS	Gardner 0-10	5	(
Johnson KS	Gardner 0-10	43	2,242
Johnson KS	Gardner Township 0-01	43	615
Johnson KS	Gardner Township 0-01	121	170
Johnson KS	Gardner Township 0-02	5	846
Johnson KS	Gardner Township 0-02	43	54
Johnson KS	Gardner Township 0-10	5	18
Johnson KS	Gardner Township 0-10	43	(
Johnson KS	Gardner Township 0-11	43	775
Johnson KS	Gardner Township 0-11	121	158
Johnson KS	Leawood 3-06	27	254
Johnson KS	Leawood 3-06	28	2,20
Johnson KS	Lenexa 2-02	30	1,53
Johnson KS	Lenexa 2-02	117	917
Johnson KS	Lenexa 3-06	17	554
Johnson KS	Lenexa 3-06	23	544
Johnson KS	Lenexa 4-03	23	2,856
Johnson KS	Lenexa 4-03	108	
Johnson KS	Lenexa 4-04	23	(
Johnson KS	Lenexa 4-04	108	1,129
Johnson KS	Lenexa 4-06	30	18
Johnson KS	Lenexa 4-06	108	1,79
Johnson KS	Lenexa 4-10	23	159
Johnson KS	Lenexa 4-10	108	62
Johnson KS	Lexington Township 0-01	117	22
Johnson KS	Lexington Township 0-01	121	1,25
Johnson KS	McCamish Township 0-01	5	14
Johnson KS	McCamish Township 0-01	43	17
Johnson KS	McCamish Township 0-02	43	34
Johnson KS	McCamish Township 0-02	121	31

County	Voting District	District	Population
Johnson KS	Merriam 1-01	18	275
Johnson KS	Merriam 1-01	24	741
Johnson KS	Merriam 1-02	18	739
Johnson KS	Merriam 1-02	24	732
Johnson KS	Merriam 2-01	18	1,380
Johnson KS	Merriam 2-01	24	306
Johnson KS	Mission 4-03	24	394
Johnson KS	Mission 4-03	25	302
Johnson KS	Olathe 1-09	15	C
Johnson KS	Olathe 1-09	78	1,739
Johnson KS	Olathe 1-15	26	792
Johnson KS	Olathe 1-15	78	698
Johnson KS	Olathe 1-20	15	1,451
Johnson KS	Olathe 1-20	121	559
Johnson KS	Olathe 1-22	15	636
Johnson KS	Olathe 1-22	43	C
Johnson KS	Olathe 1-22	121	3,712
Johnson KS	Olathe 1-26	15	64
Johnson KS	Olathe 1-26	26	(
Johnson KS	Olathe 2-04	15	1,028
Johnson KS	Olathe 2-04	121	1,224
Johnson KS	Olathe 2-05	14	2,215
Johnson KS	Olathe 2-05	121	521
Johnson KS	Olathe 3-02	15	494
Johnson KS	Olathe 3-02	49	1,737
Johnson KS	Olathe 3-08	15	745
Johnson KS	Olathe 3-08	49	814
Johnson KS	Olathe 3-21	26	1,245
Johnson KS	Olathe 3-21	78	1,820
Johnson KS	Olathe 4-01	30	1,629
Johnson KS	Olathe 4-01	108	65
Johnson KS	Olathe 4-04	30	829
Johnson KS	Olathe 4-04	108	376
Johnson KS	Olathe 4-06	30	1,10
Johnson KS	Olathe 4-06	49	1,95
Johnson KS	Olathe 4-07	30	1,092
Johnson KS	Olathe 4-07	49	1,538
Johnson KS	Olathe 4-09	49	
Johnson KS	Olathe 4-09	108	2,32
Johnson KS	Olathe 4-16	30	93
Johnson KS	Olathe 4-16	108	12:
Johnson KS	Olathe Township 0-01	14	1.
Johnson KS	Olathe Township 0-01	121	55
Johnson KS	Olathe Township 0-02	5	
Johnson KS	Olathe Township 0-02	15	5
Johnson KS	Olathe Township 0-02	26	5
Johnson KS	Olathe Township 0-06	15	1-

County	Voting District	District	Population
Johnson KS	Olathe Township 0-06	26	0
Johnson KS	Olathe Township 0-08	14	6
Johnson KS	Olathe Township 0-08	121	40
Johnson KS	Overland Park 1-05	21	347
Johnson KS	Overland Park 1-05	24	599
Johnson KS	Overland Park 1-16	19	894
Johnson KS	Overland Park 1-16	21	1,283
Johnson KS	Overland Park 1-19	22	1,744
Johnson KS	Overland Park 1-19	23	361
Johnson KS	Overland Park 1-22	21	622
Johnson KS	Overland Park 1-22	24	90
Johnson KS	Overland Park 2-05	22	502
Johnson KS	Overland Park 2-05	23	1,177
Johnson KS	Overland Park 2-20	16	825
Johnson KS	Overland Park 2-20	29	0
Johnson KS	Overland Park 2-24	19	972
Johnson KS	Overland Park 2-24	20	1,227
Johnson KS	Overland Park 2-25	19	789
Johnson KS	Overland Park 2-25	20	610
Johnson KS	Overland Park 3-04	22	744
Johnson KS	Overland Park 3-04	29	659
Johnson KS	Overland Park 3-06	16	0
Johnson KS	Overland Park 3-06	22	205
Johnson KS	Overland Park 3-06	29	1,254
Johnson KS	Overland Park 3-09	16	0
Johnson KS	Overland Park 3-09	23	1,626
Johnson KS	Overland Park 4-02	8	802
Johnson KS	Overland Park 4-02	49	1,691
Johnson KS	Overland Park 4-13	16	1,291
Johnson KS	Overland Park 4-13	49	86
Johnson KS	Overland Park 4-15	8	1,036
Johnson KS	Overland Park 4-15	16	1,094
Johnson KS	Overland Park 5-10	20	318
Johnson KS	Overland Park 5-10	28	1,321
Johnson KS	Overland Park 5-13	20	1,442
Johnson KS	Overland Park 5-13	28	502
Johnson KS	Overland Park 6-08	8	3,162
Johnson KS	Overland Park 6-08	26	2,246
Johnson KS	Overland Park 6-08	27	1,352
Johnson KS	Overland Park 6-09	8	996
Johnson KS	Overland Park 6-09	27	923
Johnson KS	Overland Park 6-09	48	1,278
Johnson KS	Overland Park 6-10	27	473
Johnson KS	Overland Park 6-10	48	1,952
Johnson KS	Overland Park 6-13	27	3,161
Johnson KS	Overland Park 6-13	28	92
Johnson KS	Overland Park 6-20	26	23
JOHNSON KS	Overland I dik o 20	20	

County	Voting District	District	Population
Johnson KS	Overland Park 6-20	27	1,159
Johnson KS	Prairie Village 1-03	21	1,369
Johnson KS	Prairie Village 1-03	25	215
Johnson KS	Shawnee 1-04	18	959
Johnson KS	Shawnee 1-04	39	815
Johnson KS	Shawnee 1-05	18	1,724
Johnson KS	Shawnee 1-05	39	193
Johnson KS	Shawnee 3-02	39	1,266
Johnson KS	Shawnee 3-02	117	1,580
Johnson KS	Shawnee 3-05	39	180
Johnson KS	Shawnee 3-05	117	1,718
Johnson KS	Shawnee 3-07	39	2,155
Johnson KS	Shawnee 3-07	117	774
Johnson KS	Shawnee 4-01	18	1,396
Johnson KS	Shawnee 4-01	23	289
Johnson KS	Shawnee 4-06	17	1,386
Johnson KS	Shawnee 4-06	39	0
Johnson KS	Shawnee 4-09	17	2,542
Johnson KS	Shawnee 4-09	117	179
Johnson KS	Shawnee 4-11	17	342
Johnson KS	Shawnee 4-11	39	1,541
Johnson KS	Spring Hill 0-01	5	104
Johnson KS	Spring Hill 0-01	26	4,553
Johnson KS	Spring Hill Township 0-01	5	521
Johnson KS	Spring Hill Township 0-01	15	552
Johnson KS	Spring Hill Township 0-01	26	719
Leavenworth KS	Boling/High Prairie Township	38	1,278
Leavenworth KS	Boling/High Prairie Township	40	345
Leavenworth KS	Boling/High Prairie Township	41	294
Leavenworth KS	Boling/High Prairie Township	42	88
Leavenworth KS	Kickapoo Township	41	1,663
Leavenworth KS	Kickapoo Township	42	100
Leavenworth KS	Leavenworth Ward 2 Precinct 2	40	576
Leavenworth KS	Leavenworth Ward 2 Precinct 2	41	164
Leavenworth KS	Leavenworth Ward 6 Precinct 2	38	503
Leavenworth KS	Leavenworth Ward 6 Precinct 2	40	640
Leavenworth KS	Leavenworth Ward 6 Precinct 4	38	644
Leavenworth KS	Leavenworth Ward 6 Precinct 4	41	1,418

County	Voting District	District	Population
Leavenworth KS	Leavenworth Ward 7	38	1,737
	Precinct 3		
Leavenworth KS	Leavenworth Ward 7	40	2,069
	Precinct 3	201	8 0920
Leavenworth KS	Sherman Township	38	2,164
Leavenworth KS	Sherman Township	42	213
Leavenworth KS	South Delaware 1 S5 H38	38	0
Leavenworth KS	South Delaware 1 S5 H38	40	18
Leavenworth KS	South Delaware 2	40	0
Leavenworth KS	South Delaware 2	41	0
Leavenworth KS	Stranger/Stranger Township Voting District	38	973
Leavenworth KS	Stranger/Stranger	42	553
	Township Voting District		
Leavenworth KS	Walnut Township Voting	38	803
	District		
Leavenworth KS	Walnut Township Voting District	42	552
Lyon KS	Precinct 03	60	1,597
Lyon KS	Precinct 03	76	0
Lyon KS	Precinct 27	13	208
Lyon KS	Precinct 27	60	576
Lyon KS	Precinct 28	13	11
Lyon KS	Precinct 28	60	66
Lyon KS	Precinct 28	76	560
Lyon KS	Precinct 29	13	163
Lyon KS	Precinct 29	60	98
Lyon KS	Precinct 31	13	475
Lyon KS	Precinct 31	76	619
McPherson KS	Delmore Township	70	C
McPherson KS	Delmore Township	73	194
Miami KS	East Valley Township	6	365
Miami KS	East Valley Township	9	31
Miami KS	Miami Township	6	217
Miami KS	Miami Township	9	328
Miami KS	Mound Township	5	156
Miami KS	Mound Township	9	544
Miami KS	North Marysvill Township C2	5	11
Miami KS	North Marysvill Township C2	6	198
Miami KS	North Marysville Township C3	5	449
Miami KS	North Marysville Township C3	6	314
Miami KS	Osawatomie Township	5	587
Miami KS	Osawatomie Township	6	9
Miami KS	Osawatomie Township	9	98

County	Voting District	District	Population
Miami KS	Osawatomie Ward 4	5	85
Miami KS	Osawatomie Ward 4	6	932
Miami KS	Osawatomie Ward 4	9	0
Miami KS	Richland Township	5	1,906
Miami KS	Richland Township	6	119
Miami KS	South Marysville Township C2	5	0
Miami KS	South Marysville Township C2	6	1,333
Miami KS	Spring Hill City Precinct 01	5	12
Miami KS	Spring Hill City Precinct 01	6	3
Miami KS	Spring Hill City Precinct 01	26	2,791
Miami KS	Stanton Township	5	766
Miami KS	Stanton Township	6	90
Miami KS	Sugar Creek Township	6	249
Miami KS	Sugar Creek Township	9	246
Miami KS	West Valley Township	6	343
	Exclave		
Miami KS	West Valley Township Exclave	9	55
Montgomery KS	Fawn Creek Township Tyro	11	2
Montgomery KS	Fawn Creek Township Tyro	12	438
Montgomery KS	Independence City Ward 3 Precinct 2	11	395
Montgomery KS	Independence City Ward 3 Precinct 2	12	52
Montgomery KS	Independence City Ward 6 Precinct 2 H12	11	49
Montgomery KS	Independence City Ward 6 Precinct 2 H12	12	150
Montgomery KS	Independence Township 1 H12	11	0
Montgomery KS	Independence Township 1 H12	12	224
Neosho KS	Canville Township	2	239
Neosho KS	Canville Township	7	312
Neosho KS	Chanute Ward 3 Precinct 3	2	254
Neosho KS	Chanute Ward 3 Precinct 3	7	1,212
Neosho KS	Chanute Ward 4 Precinct 2	2	16
Neosho KS	Chanute Ward 4 Precinct 2	7	653
Neosho KS	Chanute Ward 4 Precinct 3	2	66
Neosho KS	Chanute Ward 4 Precinct 3	7	612

County	Voting District	District	Population
leosho KS	South Tioga West Township	2	24
leosho KS	South Tioga West Township	7	104
leosho KS	South Tioga West Township Enclave	2	21
leosho KS	South Tioga West Township Enclave	7	5
Sage KS	Fairfax Township	54	454
Sage KS	Fairfax Township	76	156
Sage KS	Grant Township	54	37
Sage KS	Grant Township	76	249
Sage KS	Michigan Valley Township	54	101
Sage KS	Michigan Valley Township	76	365
Sage KS	Superior Township	54	33
Sage KS	Superior Township	76	210
ottawatomie KS	Blue Township	51	4,229
ottawatomie KS	Blue Township	61	697
ottawatomie KS	St. George Township S17	51	
ottawatomie KS	St. George Township S17	61	3,271
ottawatomie KS	Wamego Township S18		1,172
ottawatomie KS	Warnego Township S18	51 61	63
ratt KS	Pratt Ward 4		263
ratt KS	Pratt Ward 4	114 116	1,513
ratt KS	Pratt Ward 5		0
ratt KS	Pratt Ward 5	114	320
ratt KS	Township 11	116	946
ratt KS	Township 11	114	200
ratt KS	1. C.	116	203
ratt KS	Township 12	114	485
	Township 12	116	395
ratt KS ratt KS	Township 7	114	225
	Township 7	116	42
eno KS	Haven Township	101	1,470
eno KS eno KS	Haven Township	114	77
	Hutchinson Precinct 13	102	620
eno KS	Hutchinson Precinct 13	104	381
eno KS	Hutchinson Precinct 22	102	0
eno KS	Hutchinson Precinct 22	104	1,568
eno KS	Hutchinson Precinct 26 Exclave	102	229
eno KS	Hutchinson Precinct 26 Exclave	114	0
eno KS	South Clay Township H101	102	185
eno KS	South Clay Township H101	104	609
eno KS	South Clay Township H101	114	244

County	Voting District	District	Population
Reno KS	Valley Township	101	4
Reno KS	Valley Township	114	835
Reno KS	Yoder Township	102	0
Reno KS	Yoder Township	114	815
Riley KS	Fort Riley A Madison Township	64	4,787
Riley KS	Fort Riley A Madison Township	68	1,655
Riley KS	Fort Riley B Madison Township	64	803
Riley KS	Fort Riley B Madison Township	68	1,035
Riley KS	Manhattan City Ward 2 Precinct 3	51	2,223
Riley KS	Manhattan City Ward 2 Precinct 3	66	1,150
Riley KS	Manhattan City Ward 2 Precinct 4	61	563
Riley KS	Manhattan City Ward 2 Precinct 4	66	1,302
Riley KS	Manhattan City Ward 4 Precinct 2	66	471
Riley KS	Manhattan City Ward 4 Precinct 2	67	0
Riley KS	Manhattan City Ward 4 Precinct 3	66	394
Riley KS	Manhattan City Ward 4 Precinct 3	67	1,068
Riley KS	Manhattan City Ward 5 Precinct 11	66	0
Riley KS	Manhattan City Ward 5 Precinct 11	67	3,442
Riley KS	Manhattan Township Precinct 1	64	470
Riley KS	Manhattan Township Precinct 1	66	0
Riley KS	Manhattan Township Precinct 3	67	206
Riley KS	Manhattan Township Precinct 3	68	9
Riley KS	Manhattan Township Precinct 4	61	408
Riley KS	Manhattan Township Precinct 4	64	554
Riley KS	Manhattan Township Precinct 4	66	3
Riley KS	Wildcat Township	64	782
Riley KS	Wildcat Township	67	5
Saline KS	Elm Creek Township	71	294

Population	District	Voting District	County
518	107	Elm Creek Township	Saline KS
659	69	Eureka Township	Saline KS
0	71	Eureka Township	Saline KS
143	69	Ohio Township	Saline KS
291	107	Ohio Township	Saline KS
1,423	71	Salina Precinct 01 Part A	Saline KS
0	107	Salina Precinct 01 Part A	Saline KS
1,318	71	Salina Precinct 02	Saline KS
188	107	Salina Precinct 02	Saline KS
331	69	Salina Precinct 03	Saline KS
893	107	Salina Precinct 03	Saline KS
418	69	Salina Precinct 07	Saline KS
845	107	Salina Precinct 07	Saline KS
145	69	Salina Precinct 08	Saline KS
834	71	Salina Precinct 08	Saline KS
163	107	Salina Precinct 08	Saline KS
393	69	Salina Precinct 10	Saline KS
598	71	Salina Precinct 10	Saline KS
739	69	Salina Precinct 25	Saline KS
455	71	Salina Precinct 25	Saline KS
330	69	Salina Precinct 28	Saline KS
567	71	Salina Precinct 28	Saline KS
532	69	Salina Precinct 29	Saline KS
709	71	Salina Precinct 29	Saline KS
866	69	Salina Precinct 31	Saline KS
1,672	71	Salina Precinct 31	Saline KS
1,617	69	Salina Precinct 34	Saline KS
649	71	Salina Precinct 34	Saline KS
43	69	Smokey Hill Township Part B	Saline KS
0	71	Smokey Hill Township Part B	Saline KS
179	107	Smokey Hill Township Part B	Saline KS
321	69	Spring Creek Township	Saline KS
126	107	Spring Creek Township	Saline KS
107	69	Washington Township (307)	Saline KS
8	107	Washington Township (307)	Saline KS
2,980	83	109 Precinct	Sedgwick KS
884	84	109 Precinct	Sedgwick KS
29	89	127 Precinct	Sedgwick KS
1,123	91	127 Precinct	Sedgwick KS
139	83	207 Precinct	Sedgwick KS
5,326	. 88	207 Precinct	Sedgwick KS
1,468	85	221 Precinct	Sedgwick KS
0	87	221 Precinct	Sedgwick KS

Population	District	Voting District	County
1,457	85	222 Precinct	Sedgwick KS
1,769	87	222 Precinct	Sedgwick KS
3,253	87	223 Precinct	Sedgwick KS
0	99	223 Precinct	Sedgwick KS
1,689	88	226 Precinct	Sedgwick KS
2,838	99	226 Precinct	Sedgwick KS
0	87	228 Precinct	Sedgwick KS
3,304	99	228 Precinct	Sedgwick KS
0	87	240 Precinct	Sedgwick KS
527	99	240 Precinct	Sedgwick KS
3,982	83	306 Precinct	Sedgwick KS
521	84	306 Precinct	Sedgwick KS
1,642	83	309 Precinct	Sedgwick KS
2,152	86	309 Precinct	Sedgwick KS
335	88	309 Precinct	Sedgwick KS
1,974	81	311 Precinct	Sedgwick KS
0	98	311 Precinct	Sedgwick KS
0	81	312 Precinct	Sedgwick KS
1,961	98	312 Precinct	Sedgwick KS
986	96	316 Precinct	Sedgwick KS
1,981	98	316 Precinct	Sedgwick KS
2,069	96	325 Precinct	Sedgwick KS
442	97	325 Precinct	Sedgwick KS
195	93	403 Precinct	Sedgwick KS
1,551	94	403 Precinct	Sedgwick KS
1,019	93	410 Precinct	Sedgwick KS
2,828	101	410 Precinct	Sedgwick KS
. 0	94	412 Precinct	Sedgwick KS
5,293	97	412 Precinct	Sedgwick KS
0	93	413 Precinct	Sedgwick KS
3,716	94	413 Precinct	Sedgwick KS
1,211	93	414 Precinct	Sedgwick KS
0	94	414 Precinct	Sedgwick KS
0	97	414 Precinct	Sedgwick KS
2,236	96	419 Precinct	Sedgwick KS
517	97	419 Precinct	Sedgwick KS
3,318	96	420 Precinct	Sedgwick KS
286	97	420 Precinct	Sedgwick KS
3,218	96	423 Precinct	Sedgwick KS
0	97	423 Precinct	Sedgwick KS
0	98	423 Precinct	Sedgwick KS
0	91	510 Precinct	Sedgwick KS
2,308	100	510 Precinct	Sedgwick KS
1,055	90	512 Precinct	Sedgwick KS
5,394	91	512 Precinct	Sedgwick KS
2,447	90	513 Precinct	Sedgwick KS
	50	;=5000000000000000000000000000000000000	Sedgwick KS

Population	District	Voting District	County
0	100	513 Precinct	Sedgwick KS
C	94	527 Precinct	Sedgwick KS
2,901	100	527 Precinct	Sedgwick KS
O	84	615 Precinct	Sedgwick KS
8,040	103	615 Precinct	Sedgwick KS
972	91	618 Precinct	Sedgwick KS
540	92	618 Precinct	Sedgwick KS
1,586	103	618 Precinct	Sedgwick KS
155	93	Attica 2 Precinct	Sedgwick KS
347	101	Attica 2 Precinct	Sedgwick KS
2,594	89	Bel Aire 1 Precinct	Sedgwick KS
. 7	91	Bel Aire 1 Precinct	Sedgwick KS
296	81	Derby 21 Precinct	Sedgwick KS
1,619	82	Derby 21 Precinct	Sedgwick KS
0	93	Goddard 2 Precinct	Sedgwick KS
0	101	Goddard 2 Precinct	Sedgwick KS
0	90	Grant 14 Precinct	Sedgwick KS
0	91	Grant 14 Precinct	Sedgwick KS
2,943	81	Gypsum 1 Precinct	Sedgwick KS
321	88	Gypsum 1 Precinct	Sedgwick KS
1,189	81	Gypsum 2 Precinct	Sedgwick KS
0	88	Gypsum 2 Precinct	Sedgwick KS
0	93	Haysville 11 Precinct	Sedgwick KS
1,984	98	Haysville 11 Precinct	Sedgwick KS
0	93	Haysville 14 Precinct	Sedgwick KS
0	98	Haysville 14 Precinct	Sedgwick KS
2,397	93	Haysville 31 Precinct	Sedgwick KS
839	98	Haysville 31 Precinct	Sedgwick KS
0	90	Kechi 7 Precinct	Sedgwick KS
9	91	Kechi 7 Precinct	Sedgwick KS
14	89	Kechi 8 Precinct	Sedgwick KS
0	91	Kechi 8 Precinct	Sedgwick KS
0	91	Kechi 9 Precinct	Sedgwick KS
0	103	Kechi 9 Precinct	Sedgwick KS
0	83	Minneha 12 Precinct	Sedgwick KS
3	88	Minneha 12 Precinct	Sedgwick KS
60	88	Minneha 3 Precinct	Sedgwick KS
8	99	Minneha 3 Precinct	Sedgwick KS
399	90	Park 1 Precinct	Sedgwick KS
346	91	Park 1 Precinct	Sedgwick KS
631	90	Park 13 Precinct	Sedgwick KS
0	91	Park 13 Precinct	Sedgwick KS
26	90	Park 2 Precinct	Sedgwick KS
404	91	Park 2 Precinct	Sedgwick KS
0	97	Riverside 10 Precinct	Sedgwick KS
0	98	Riverside 10 Precinct	Sedgwick KS
U	81	Riverside 3 Precinct	Sedgwick KS

County	Voting District	District	Population
Sedgwick KS	Riverside 3 Precinct	98	1,402
Sedgwick KS	Riverside 6 Precinct	81	0
Sedgwick KS	Riverside 6 Precinct	98	219
Sedgwick KS	Salem 1 Precinct	93	2,264
Sedgwick KS	Salem 1 Precinct	98	64
Sedgwick KS	Salem 2 Precinct	93	584
Sedgwick KS	Salem 2 Precinct	98	1,011
Sedgwick KS	VA Precinct	72	194
Sedgwick KS	VA Precinct	90	1,144
Sedgwick KS	Wichita Precinct 613 S25	91	0
Sedgwick KS	Wichita Precinct 613 S25	105	0
Shawnee KS	Kiro	50	972
Shawnee KS	Kiro	57	0
Shawnee KS	North Mission	52	238
Shawnee KS	North Mission	53	3
Shawnee KS	North Tecumseh	50	0
Shawnee KS	North Tecumseh	54	934
Shawnee KS	North Tecumseh	57	0
Shawnee KS	Northwest Monmouth	54	495
Shawnee KS	Northwest Monmouth	56	581
Shawnee KS	Topeka Ward 1 Precinct 05	50	39
Shawnee KS	Topeka Ward 1 Precinct 05	55	0
Shawnee KS	Topeka Ward 1 Precinct 05	57	1,408
Shawnee KS	Topeka Ward 1 Precinct 06	50	1,727
Shawnee KS	Topeka Ward 1 Precinct 06	57	0
Shawnee KS	Topeka Ward 10 Precinct 02	53	532
Shawnee KS	Topeka Ward 10 Precinct 02	57	0
Shawnee KS	Topeka Ward 11 Precinct 10	52	C
Shawnee KS	Topeka Ward 11 Precinct 10	53	551
Sumner KS	Conway Township	79	233
Sumner KS	Conway Township	116	848
Sumner KS	Downs Township	79	86
Sumner KS	Downs Township	80	53
Sumner KS	Eden Township	79	364
Sumner KS	Eden Township	116	56
Sumner KS	Gore Township	79	409
Sumner KS	Gore Township	82	280
Sumner KS	Jackson Township	79	28
Sumner KS	Jackson Township	80	89

Population	District	Voting District	County
0	79	Valverde Township	Sumner KS
118	80	Valverde Township	Sumner KS
163	79	Wellington Township H116	Sumner KS
21	80	Wellington Township H116	Sumner KS
350	32	Kansas City Ward 1 Precinct 03	Wyandotte KS
4	35	Kansas City Ward 1 Precinct 03	Wyandotte KS
0	37	Kansas City Ward 1 Precinct 03	Wyandotte KS
1,362	34	Kansas City Ward 10 Precinct 02	Wyandotte KS
1,655	35	Kansas City Ward 10 Precinct 02	Wyandotte KS
2,056	34	Kansas City Ward 11 Precinct 03	Wyandotte KS
56	35	Kansas City Ward 11 Precinct 03	Wyandotte KS
1,791	34	Kansas City Ward 11 Precinct 08	Wyandotte KS
161	36	Kansas City Ward 11 Precinct 08	Wyandotte KS
464	34	Kansas City Ward 11 Precinct 09	Wyandotte KS
1,088	36	Kansas City Ward 11 Precinct 09	Wyandotte KS
926	36	Kansas City Ward 11 Precinct 10	Wyandotte KS
509	37	Kansas City Ward 11 Precinct 10	Wyandotte KS
249	36	Kansas City Ward 11 Precinct 11	Wyandotte KS
1,260	37	Kansas City Ward 11 Precinct 11	Wyandotte KS
796	31	Kansas City Ward 12 Precinct 05	Wyandotte KS
489	33	Kansas City Ward 12 Precinct 05	Wyandotte KS
135	37	Kansas City Ward 12 Precinct 05	Wyandotte KS
1,030	33	Kansas City Ward 12 Precinct 08	Wyandotte KS
645	37	Kansas City Ward 12 Precinct 08	Wyandotte KS
1,086	33	Kansas City Ward 12 Precinct 09	Wyandotte KS
150	37	Kansas City Ward 12 Precinct 09	Wyandotte KS

Population	District	Voting District	County
482	33	Kansas City Ward 12 Precinct 10	Wyandotte KS
248	37	Kansas City Ward 12 Precinct 10	Wyandotte KS
411	34	Kansas City Ward 13 Precinct 03	Wyandotte KS
792	35	Kansas City Ward 13 Precinct 03	Wyandotte KS
200	34	Kansas City Ward 13 Precinct 04	Wyandotte KS
964	35	Kansas City Ward 13 Precinct 04	Wyandotte KS
1,170	35	Kansas City Ward 13 Precinct 05	Wyandotte KS
201	36	Kansas City Ward 13 Precinct 05	Wyandotte KS
1,187	35	Kansas City Ward 13 Precinct 06	Wyandotte KS
358	36	Kansas City Ward 13 Precinct 06	Wyandotte KS
1,251	36	Kansas City Ward 14 Precinct 08	Wyandotte KS
0	38	Kansas City Ward 14 Precinct 08	Wyandotte KS
1,054	36	Kansas City Ward 14 Precinct 15	Wyandotte KS
943	38	Kansas City Ward 14 Precinct 15	Wyandotte KS
6	34	Kansas City Ward 2 Precinct 03	Wyandotte KS
198	35	Kansas City Ward 2 Precinct 03	Wyandotte KS
1,312	34	Kansas City Ward 2 Precinct 05	Wyandotte KS
45	35	Kansas City Ward 2 Precinct 05	Wyandotte KS
1,593	34	Kansas City Ward 3 Precinct 04	Wyandotte KS
113	35	Kansas City Ward 3 Precinct 04	Wyandotte KS
1,074	31	Kansas City Ward 7 Precinct 01	Wyandotte KS
0	37	Kansas City Ward 7 Precinct 01	Wyandotte KS
1,088	31	Kansas City Ward 7 Precinct 02	Wyandotte KS
36	37	Kansas City Ward 7 Precinct 02	Wyandotte KS
1,436	31	Kansas City Ward 7 Precinct 03	Wyandotte KS

County	Voting District	District	Population
Wyandotte KS	Kansas City Ward 7 Precinct 03	37	0
Wyandotte KS	Kansas City Ward 7 Precinct 08	31	2,151
Wyandotte KS	Kansas City Ward 7 Precinct 08	37	1,040
Wyandotte KS	Kansas City Ward 9 Precinct 04	32	93
Wyandotte KS	Kansas City Ward 9 Precinct 04	37	306
Wyandotte KS	Kansas City Ward 9 Precinct 06	34	15
Wyandotte KS	Kansas City Ward 9 Precinct 06	37	1,762
Wyandotte KS	Kansas City Ward 9 Precinct 07	33	275
Wyandotte KS	Kansas City Ward 9 Precinct 07	37	1,755
Wyandotte KS	Kansas City Ward 9 Precinct 11	33	43
Wyandotte KS	Kansas City Ward 9 Precinct 11	37	1,688
Wyandotte KS	Kansas City Ward 9 Precinct 13	33	1,150
Wyandotte KS	Kansas City Ward 9 Precinct 13	37	243
Wyandotte KS	Kansas City Ward 9 Precinct 14	33	1,251
Wyandotte KS	Kansas City Ward 9 Precinct 14	37	89